



A directory of nature-based activity providers

Rushcliffe







Nottingham Community and Voluntary Service

A partnership approach to Green Social Prescribing in Nottingham and Nottinghamshire

Carefound Home Care is proud to sponsor the Rushcliffe Big Green Book

Contents



Page	Content
2	Contents page / Our Contact Details
3	Foreword / Icon Key
4	GreenSpace Trusted Providers / Dementia Friendly
5	Finding an activity for yourself: What do you need to know about the Mental Health Levels?
6	Mental Health Levels explained for Social Prescribers
7	Benefits of Physical Activity
8	Rushcliffe Area Map and Healthcare Practices
9-14	Rushcliffe South
15-18	Rushcliffe Central
19-24	Rushcliffe North
25-29	Rushcliffe: All Areas
30-33	Various Locations: Nottinghamshire
34	Walking Apps
35-36	Rushcliffe Green Spaces Map
37-39	Nature Reserves in Rushcliffe
40-41	Parks and Pitches in Rushcliffe
42-44	Walking Routes in Rushcliffe
45	'Rushcliffe 100' Walk Challenge
46	Countryside Code
47	Rushcliffe Greenground map

Please note: All information is correct at the time of publishing. The Big Green Book will be updated bi-annually. The latest version, along with an entry request form, will always be accessible at <u>rushcliffehealth.org/green-book</u>

If you find that there is anything incorrect, or if you have any feedback or update requests, please contact the team via the email below. We are also looking for sponsors for the Rushcliffe Big Green Book. Please contact us if you are interested in working together. rushcliffebiggreenbook@gmail.com

A special thanks to Nottingham Community and Voluntary Service (NCVS) for all their hard work on developing the Rushcliffe Big Green Book and to Carefound Home Care for their sponsorship.

Foreword

What is the Rushcliffe Big Green Book?

The Rushcliffe Big Green Book has been developed as part of the GreenSpace Green Social Prescribing Project and it is a directory of nature-based activities and opportunities around Rushcliffe.

What is Green Social Prescribing?

Green Social Prescribing is the practice of supporting people in engaging in nature-based interventions and activities to improve their mental health.

Who is the Rushcliffe Big Green Book for?

It is designed to be used by social prescribers and healthcare workers who want to find activities for their patients, as well as individuals who are looking for an activity to get involved in.

How is the Rushcliffe Big Green Book organised?

The information is split into North, Central and South Rushcliffe to help people choose an activity that is local and easily accessible to them. The book outlines the facilities available, and details of the level of mental health need that each group is able to support to ensure people are able to access activities that are suitable for their needs.

It is advised that if you are unsure whether an activity could support the level of mental health need or you require further information to contact the provider directly prior to attending any activities.

What are the icons for?

Each entry in the book uses icons to display the facilities available at each location. You can use these to find out if there are toilets available, accessibility needs and more. See the icon key below:









Toilets

Changing

Accessibility

Handwashing available

based

Water



1

Bike Racks Shelter available



Walking Group



Operates through Winter

Hot Drink Facilities

Dementia Friendly*

GreenSpace Trusted Providers

If an organisation has the GreenSpace Trusted Provider logo, that means they have been through the process of joining the GreenSpace green social prescribing project and have demonstrated that they have all the necessary policies, procedures and insurance in place and have self-assessed the level of need that they are able to support.



The level of support that an organisation is able to provide is identified using Mental Health Levels. These levels are used to make sure you're making an appropriate connection with an activity.

If you are looking for an activity for yourself, please see the Mental Health Levels on page 4.

If you are linking a client to an activity, please see the Refers Mental Health Levels on page 5.

Dementia Friendly

Rushcliffe is committed to working to become a Dementia Friendly community. Our goal is to help residents living with dementia, and their carers, enjoy better, more independent lives for longer.

Working to become

If an organisation has the Dementia Friendly flower logo, that means they have received 'Dementia Friends' information session.

Dementia Friends is a light touch information awareness session to reduce stigma and spread knowledge about dementia.

If you are interested in arranging a Dementia Friends session please contact jas.mahil@alzheimers.org.uk or dementiafriends@alzheimers.org.uk

To find out more about Rushcliffe working towards becoming a dementia friendly community and how you can get involved, visit the Rushcliffe Dementia Action Network (RDAN) website - www.rdan.org.uk

Carefound Home Care

Carefou Carefound Home Care provides personalised home care services to older people across Rushcliffe, with our local branch based in West Bridgford.

We're proud to be one of the few providers rated 'Outstanding' by the Care Quality Commission (CQC). Our services range from flexible hourly care to live-in or respite care, supporting everything from basic help around the home to specialist care for conditions like dementia.

Our carers are carefully selected, fully trained and backed by 24/7 support from our local team. We're also proud to support dementia initiatives in Rushcliffe, including the Dementia Action Network and the Green Memory Café.

We're honoured to contribute to The Big Green Book, a fantastic resource for local healthcare workers, families and individuals, promoting nature-based activities to enhance mental and physical well-being.

Finding an activity for yourself: What do you need to know about the Mental Health Levels?

The Mental Health Levels outlined below have been developed with the GreenSpace Mental Health Lead to enable groups and organisations to identify the level of need that they are able to support. When you are choosing an activity, use the level to help you to work out whether this group has the support in place that will help you. If you consider yourself to have a higher level of need, you may be able to attend an activity with a carer or support worker, please contact the organisation directly to discuss your needs before attending for the first time.

Level Zero: This activity is for you if...

You if you are feeling well

You want to look after your mental and physical health

You want to try a green or nature-based activity

Level One: This activity is for you if...

You are seeing your GP about your mental health or are having some support from a health worker or social prescriber

You feel lonely, you have a low mood and/or lack of motivation/structure/routine

You are experiencing symptoms of anxiety and/or mild depression

Your mood/feelings are having a negative effect on your wellbeing

Level Two: This activity is for you if...

You are currently getting support from your GP and receiving psychological therapies, such as cognitive behavioural therapy (CBT) or counselling

You are taking short term medication and/or under ongoing monitoring, and this support is helping you to manage your mental health.

You feel a 'Green Buddy' would help you to go along to the first couple of sessions and to help you settle in.

You need specific sessions are designed to include more support or have a specific focus on wellbeing You would benefit from a volunteer to help you or work alongside you during the sessions to help you feel more comfortable and at ease in the group.

You have identified recovery goals with your health care professional that you can work towards during the activity.

Level Three: This activity is for you if...

You have complex needs and need more than one area of support, including specialists and local mental health team.

You need support to take part in sessions. (If you have a support worker then they can attend with you.) You need a short-term programme of activity or a package tailored to meet your individual needs. You need support from a team that specialises in working with people who have long-term and/or complex mental ill health.

Level Four: This activity is for you if...

You are experiencing an acute mental health crisis which requires you to receive inpatient or intensive crisis team support

ΩR

You have a long-term serious mental illness and you need regular care and support

You need an activity in a hospital-based location, such as a hospital community garden or therapy garden. You need an activity provided by a specialist team that will make sure you get the help and support you need to get the most out of the sessions (this might include doctors and nurses and other people who have expertise in working with people with a range of complex mental health needs, both long-term and acute)

Mental Health Levels explained for Referrers

The Mental Health Levels outlined below have been developed with the GreenSpace Mental Health Lead to enable groups and organisations to identify the level of need that they are able to support. You should refer to these levels when assessing whether an organisation or activity is suitable to meet the needs of the person you are working with

Level Zero: A person who is well and wishes to take steps to safeguard their mental health

This is a person who has taken their own decision to improve their mental health through a green or nature-based activity. They will independently access advice and self-help resources as they need them and manage their own mental wellbeing without the need of additional support.

Level One: A person who is at risk of developing mental ill health

This is a person who is seeing their GP about their mental health or may have some support from a health worker because they are struggling with isolation, low mood and anxiety including social anxiety, mild depression or a lack of motivation, structure or routine which is having a negative impact on their mental wellbeing. They need a low level of support which can be managed by their GP with support from Social Prescribing pathways in the voluntary and community sector.

Level Two: A person with mild mental ill health

This is a person who needs GP support along with access to psychological therapies, such as cognitive behavioral therapy (CBT) or counselling, short term medication and/or ongoing monitoring, and they are able to manage their mental health with this support. They may need a Green Befriender to help them attend the first couple of sessions to settle in. They may need to attend specific sessions, rather than general open sessions and support is available from their Link Worker or mental health practitioner if needed. While engaging in the activity, this person may need support from a volunteer and so training is available for volunteers working in organisations that provide sessions for Level Two patients. Through this supported provision, this person will work towards the recovery goals they have identified with their health care professional and they will begin to feel the benefit to both their short term and long term recovery, with the goal of eventually being in a position to access Level One provision.

Level Three: A person with moderate mental ill health

This is a person who has more complex needs and requires more than one area of support, including specialists and local mental health team support. They may need a lot of help to engage in sessions, possibly from a support worker, and health professionals will track and review their progress as appropriate. Provision may be for a set time period or a specific package and would be delivered by services with dedicated resources and expertise in working with people who have enduring and complex mental ill health, which most community groups would not be able to provide without specialist support. Information and guidance will be provided by the referrer to assist the GreenSpace provider, with ongoing communication between the provider and referrer as needed, and there will be an agreed contact to access in the case of a crisis. This person will have a planned pathway out of Level Three provision, to be agreed between the client and their support team, moving into Level Two provision, with the possibility of reentering Level Three provision if necessary.

Level Four: A person with severe or complex mental ill health

This could be a person who is experiencing an acute mental health crisis which requires them to receive inpatient or intensive crisis team support, or it could be a person who has a long-term serious mental illness which affects how they function and they need regular care and support. This person might access GreenSpace activities within a hospital environment, such as within a hospital-based community garden or therapy garden. Activities would be provided by specialist teams, including medical professionals, who have expertise in working with people with a range of complex mental health needs, both long-term and acute. This person would need an initial visit and assessment of their individual needs prior to starting an activity and there would be continuous support to attend from a carer or health professional and ongoing communication between the referrer and the provider. There will be a planned pathway out of this provision into Level Three provision when this person is ready, which will be agreed between the person themselves and their support team.

If I could offer you a pill with no side effects but incredible health benefits, we'd all be eager to take it daily. The advantages of exercise, even something as simple as walking, are immense. I wholeheartedly encourage you to incorporate more walking into your daily routine - it not only boosts your health but also helps the environment. Why not consider walking to work, or if it's too far, perhaps walk the final mile to your workplace?

- Dr Matthew Jelpke, St George's Medical Practice

Physical activity for adults and older adults



e of	Type II Diabetes	-40%
hanc	Cardiovascular disease	-35%
onn	Falls, depression etc.	-30%
ces y	Joint and back pain	-25%
Redu	Cancers (colon and breast) -20%

Some is good, more is better

Make a start today: it's never too late

Every minute counts

Be active



Minimise sedentary time

Break up periods of inactivity







For older adults, to reduce the chance of frailty and falls

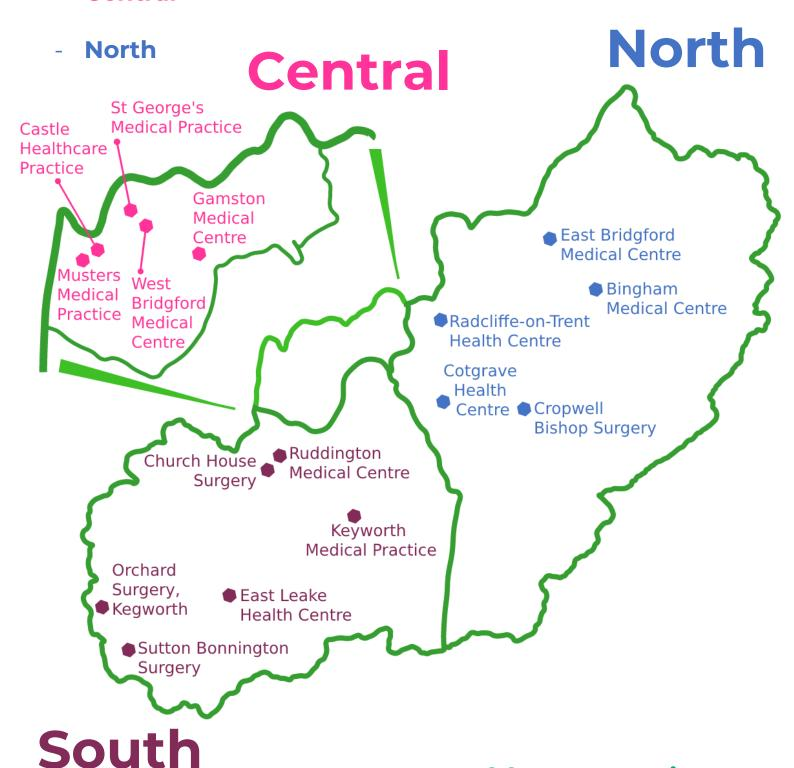
Improve balance

2 days a week

Rushcliffe Area Map

Rushcliffe is divided into three areas:

- South
- Central



Healthcare Practices





Rushcliffe Country Park



Address: Rangers Office, Rushcliffe Country Park, Mere Way, Ruddington, Nottingham. NG11 6JS

Aim: We aim to improve the park, the conservation and recreation.

Activities Available:

Volunteering available

Friends of Rushcliffe Country Park – Weds morning 9.30am - 14.00pm but can drop in and out at the visitors centre.

Rushcliffe Country Park includes a skate park, sensory play area, walking trails, gardens of friendship and an outdoor gym.

Room hire available in the new visitor centre, which has a changing places toilet.

Other activities available for groups such as children holiday activities, den building, pond dipping and outdoor table tennis - please contact the Park Rangers for more information.

Opportunities to socialise: Coffee/tea breaks, tea and biscuits include, need to bring a lunch. The park offers an opportunity to enjoy nature and an onsite café.

Key Contact:

Country Park Rangers on 0115 921 5865 countrypark@rushcliffe.gov.uk rushcliffe.gov.uk/rushcliffecountrypark/ facebook.com/rushcliffecountrypark/







0-1

Gender/ Cultures

8-15

Facilities













Transport: Car park open 8am - 6pm. The carpark is £1 for all day parking.



Boots & Brambles

Aim: Our aim at Boots & Brambles Forest School Ltd is to create a natural outdoor space where people can come together as a community to play, explore and create in the natural environment. The woods is a haven, a place of calm, inspiration and wonder. We are big believers in the power of nature and the benefits for everyone's mental and physical health gained by spending time out in nature.

Activities Available: We run a range of Forest School and outdoor sessions including baby and toddler groups, school sessions, SEMH intervention sessions, Holiday Clubs and Family Sessions as well as Outdoor Parties. Recently we have partnered up with the charity Zephyrs, offering sessions to families who have lost a child.

Sessions are very relaxed; offering time for you to immerse yourself in nature, or swing in a hammock! We offer activities such as den building, nature-based arts and crafts, firelighting, campfire cooking and much more.

Opportunities to socialise: Sessions are very relaxed and include hot drinks and usually time around the campfire circle. Address: Next to the St Peter's Church Centre, Tollerton Lane, **NG12 4FT**

Key Contact

Frances Groombridge admin@bootsandbrambles.com bootsandbrambles.com







0-2

Gender/ **Cultures**

Varies

Facilities













*Woodland site is accessible, but more difficult in wet weather due to muddy ground.

Transport:. There is car parking available.





Paradise Allotments Rushcliffe Social Prescribing

Proud winners of 2021 Celebrating Rushcliffe Award for Health & Wellbeing. To access the allotment project, you would need to request a referral to Social Prescribing via your GP Practice (Rushcliffe only).

Aim: To provide a regular opportunity to spend time in nature, to learn or practice gardening skills without pressure. To reduce isolation by meeting like-minded people. Promote healthy and active living. To have the opportunity to be mentored by existing 'allotmenteers'. Our ethos is that it is people led with all participants having equal say in what we grow.

Activities Available:

Growing fruit and veg and some flowers

- Planning what we will grow, where we will grow it.
- Harvesting and maintenance.
- Sharing of recipes using our produce.
- Social gatherings.

Our ambition is to invite speakers and specialists to host workshops and talks in relation to nature and healthy living.

During growing months we meet weekly on a Wednesday early afternoon. Cups of tea available.

During the winter we have a short pause and meet fortnightly also on a Wednesday early afternoon.

Adults only. No experience or level of fitness needed. Must be able to be independent with mobility (however our paths are accessible for wheelchair users). Maximum 1 wheelchair user per session.

Address: Paradise Allotments.

Green gate by 69 Wilford Road, Ruddington, Nottingham, NG11 6BN

Key Contact:

sophie.taylor62@nhs.net 07846507599

laura.steed4@nhs.net

07846142620

facebook.com/RushcliffeSP







Cultures*

4-12

Facilities



We do not have access to the toilet on site but we have an agreement with the local pub that we can politely ask to use their loos.

*The group in attendance is forever changing! We would always tell potential group members of the current mix

Transport:

NCT Navy Line 3 to Clifton Savages Road Stop (near Ruddington village hall and the Ruddington arms)

On street parking available. Please park with consideration to local residents.



Rushcliffe parkrun & Junior parkrun



Aim: parkrun is a free, fun, and friendly weekly event. Please register before you first come along. You only ever need to register once and don't forget to bring a scannable copy of your barcode to receive your time. Walk, jog, run, volunteer or spectate – it's up to you!

Activities Available:

Adult parkrun: Saturday at 9:00am (5km)

Junior parkrun: Sunday at 9:00am (2km for 4-14yr olds)

Opportunities to socialise: Every week we grab a post parkrun coffee at the 'Coffee and Cake by the Lake' kiosk, adjacent to the Education Centre and car park (weather permitting) - please come and join us!

Address: Rushcliffe Country Park, Mere Way, Ruddington, Nottingham, NG11 6JS

Key Contact:

Junior info:

parkrun.org.uk/rushcliffe-juniors/ Adult info: parkrun.org.uk/rushcliffe/ rushcliffe@parkrun.com



0-2





Gender/ **Cultures**

Varies

Facilities













Renew Ruddington: Green Spaces

Aim: An allotment based wellbeing group, offering gentle gardening activities and a quiet outdoor space. This is based around the principles of offering quiet shared spaces where its ok not to be ok. Our heart is to bring an end to isolation and to improve the mental wellbeing of our community.

Activities Available:

Mondays 11-1pm

Each session offers a variety of gentle gardening activities, guided by the hosts, Guests can choose an activity or simply enjoy the sheltered outdoor space and companionship. Flowers, fruit and vegetables are grown together with the aim to harvest and take home, or share with the wider community.

No specific requirements needed, either fitness or knowledge, but the majority of the gardening activities will be physical - all optional though.

Activities are run on the idea of partnering together with the opportunity for shared learning and friendship.

Opportunities to socialise: There is a sheltered communal area for sitting and making a drink and having a chat. This can be accessed freely throughout the session and there is a short structured time when the invitation is given to pause and be still, as part of an optional reflective

Address: Allotment 7, Hareham Garden Allotments, Musters Road Gate, Ruddington NG11 6HS

Key Contact:

secretary@ruddingtonbaptist.org.uk 07311 311958

ruddingtonbaptist.org.uk/whatson/renew-ruddington







Facilities









Transport: Easy, free street parking is available. The allotment is a 5 minute walk from the village bus stop on the Green. There are safe places to leave a bike.



Friends Of Meadow Park

Aim: The Friends Of Meadow Park help maintain this 44-acre site for the benefit of nature, and as a recreation space for the local community.

Activities Available:

Conservation Work Parties

We run monthly practical conservation parties on the second Saturday of each month. We meet at the back of the East Leake Parish Council offices at 9.50am and work until around mid-day. Activities typically include bulb planting, hedge laying, tree and scrub maintenance, wildflower seeding and litter picking.

Activities are sensitively orientated to the capabilities of the individuals involved.

The park includes some hardcore paths, but some can be uneven and narrow in places and are therefore not suitable for people with significant mobility issues.

There is also a local walking group (The Meadow Park Strollers) who meet (weather permitting) every Thursday at 1.30pm at the Millstone/Sculpture entrance and walk the park for around 30 minutes, enjoying a chat and some gentle exercise. The group call into one of the village cafes afterwards for refreshments. Contact 07913 328971 for more details.

Opportunities to Socialise: We are a friendly group and like to chat during our Saturday work party. The Meadow Park Strollers offer sociable walks.

Address:

Meadow Park, Gotham Road, East Leake, Nottinghamshire, LE126PF

Key Contact:

Kevin Gibbons - Chairman

Contact us via the contact form on the Meadow Park page of the village website https://east-leake.co.uk/Meadowpark or message us on Facebook https://www.facebook.com/ELFoMP/

Mental Health

Level





Mixed Gender/ **Cultures**

5 - 20

Facilities:





Getting Here:

East Leake is on the main bus route between Nottingham and Loughborough and there is free car parking in the centre of the village.





Midlands Nordic Walking



Aim: To help people become more active by Nordic Walking, especially inactive people. We enable people to make friends in a community Nordic Walking group and enjoy a gentle and effective workout at the same time.

Activities Available:

Nordic Walking community groups

We provide workshops for beginners. Any fitness can be catered for. We try to be as inclusive as possible.

There may be some exclusions, e.g. Nordic Walking is not suitable for the majority of wheelchair users. Please contact us to discuss your case.

We offer three sessions a week - one of them in Rushcliffe Country Park - that are aimed at people with long-term health conditions that mean they prefer a slower ambling type of Nordic Walk

Sessions take place at various locations and times throughout the week.

Please visit our website for more information about the times, dates, and locations of our activities. To book, please contact Catherine.

Opportunities to Socialise: Nordic Walkers can talk throughout the whole Nordic Walking session. In fact, the instructor encourages this interaction to help with participants' wellbeing. Some of the groups stay after the session for a drink and a chat.

Address:

Walks take place across various locations in Nottingham, Nottinghamshire, and Derbyshire, including:

Wollaton Hall & Deer Park University Park Attenborough Nature Reserve Bramcote Hills Park Rushcliffe Country Park

Please see our website for more details.

Key Contact:

catherine@midlandsnordicwalking.org 07940 575 758

midlandsnordicwalking.org

Mental Health Level



Average Group Size

0-2

Mixed Gender/ Cultures

2-20

Facilities:







Transport:

There is parking at all our locations (some are free, some require pay and display). All locations have public transport; the walk from the bus stop varies depending on location.



Keyworth Community Garden

Aim: Keyworth Community Garden is a garden, orchard, and wildflower meadow where local people can be involved in developing a beautiful and sustainable garden for the community to enjoy. Our aim is to provide a green space where people can connect with nature whilst having the opportunity to learn new skills and meet new friends.

We welcome people of all ages and abilities, whether this is visiting occasionally or becoming a regular volunteer working at the garden at our weekly sessions. Working in a safe and relaxed outdoor environment, we are also ideally placed to provide a space for those who may not wish to participate in more formal group activities.

Activities Available:

Tuesdays 10am-12pm, and 2pm-3pm

If you're interested in getting involved, please feel free to get in touch.

Opportunities to socialise: The volunteers and participants will wherever possible be encouraged to participate in team work through a combination of group working and peer support

Address: Accessed by the alleyway between 18 & 20 Croft Road, Keyworth.

Key Contact:

<u>branchandbloomgardening@gmail.com</u> <u>facebook.com/branchandbloomgardening</u>

Mental Health Level





0-2

Mixed age/gender

Up to

Facilities



Transport: Located on the Keyworth Connection bus route. On street parking available.





Keyworth Abundance

Aim: Our aim is to reduce food waste, to distribute and encourage people to buy and use locally produced food. We have a recycling centre. Demonstration of recycling ideas for the garden. Swapping plants and seeds. Our Repair cafe encourages mending and renewing your household items.

Activities Available:

1. Fruit picking in Keyworth.

Volunteers pick fruit from trees for owners who cannot do it themselves. We keep some for the owners and distribute the rest at our base on Saturdays from July to October. There are 2-3 weekly sessions, and all equipment is provided. An experienced member coordinates the activity. Walking to the pick is encouraged, and basic fitness is essential due to lifting crates and using long-handled pickers. Climbing ladders is possible but not required.

2. Keyworth Abundance garden. Rear of the Exchanging Rooms.

This is a great example of how to use recycled material in a small space. Using locally grown plants that have been swapped. It is a space to keep the plants for a monthly plant swap and we have new projects to get involved with as well as regular garden maintenance and a watering rota in the summer.

3. Keyworth Abundance - Allotment Plot 4.

We have a small allotment plot to grow fruit and vegetables primarily to provide produce for the Saturday stall at the ExChanging Rooms. We are redesigning the space with manageable growing beds, planting soft fruit and laying wood chip paths (winter 2023). We meet every Tuesday 1pm-3pm and Thursdays 10am - 12 noon.

Seasonal tasks include - planting, watering, weeding, picking. Special workshop ideas are planned for 2024 e.g. making a no dig bed, upcycling an old chair as a herb planter. Wildlife area is also planned. We have a seating area for socialising during tea breaks.

Opportunities to Socialise: We have a monthly social event called green drinks (first Tuesday of month) at a local pub. We have a harvest supper, summer solstice BBQ and other events throughout the year.

Address: Exchanging Rooms Rectory Field, off Elm Avenue car park, Keyworth

Key Contact:

keyworthabundance@gmail.com

07914654871

facebook.com/ExChangingrooms/

Instagram @thekeyworthabundance

Mental Health Level

Average Group Size

0-2

Mixed Age/ Gender/ **Cultures**

5-10

Families Welcome

Facilities:













Transport:

We are located in the centre of Keyworth and right next to the large Elm Avenue Car park. There is a regular bus service (Trent Barton - the Keyworth) to Keyworth (nearest stop is the square).

We have secure area for storing bicycles.





Wild Things Keyworth

Aim: We are a not-for-profit community group, passionate about raising awareness of our forgotten wildlife and the local things we can do to help in the green recovery. We want to inspire people to walk, run and cycle more and really notice what is around them. Getting closer to and appreciating nature, is known to have positive health benefits.

Activities Available:

Keyworth Hedgehog Highway

We work as volunteers to drill gaps in fences, walls and gates. This gives passing points to our red listed hedgehogs allowing them to get to the green space they need on their mile a night journeys for food, water and shelter.

We continue to extend the hedgehog highway for their safe passage and have helped other areas in Rushcliffe set up a volunteer 'drilling team' near them. Ideally we need to plant and retain more hedgerow and we continue to try and get that message out.

Could you volunteer with us or lead your own local team with our help?

Park Run Bus

Join us on the Park Run Bus, our free monthly minibus which arrives in time for Rushcliffe parkrun. Benefit from access to an award winning country park for walking, running or nature spotting.

Starting from Keyworth, it's perfect for those without transport or for those wanting to leave the car at home and wishing to benefit from group support. Plus it's wheelchair, pushchair, and dog-friendly.

Email us for pickup times/points/ dates.

Litter Picks for Wildlife

Join us on periodic litter picks to help wildlife and to raise awareness about this long standing harm in the environment.

Projects

We are currently working towards helping red listed swifts. Wild Things Keyworth holds stalls and information points at craft fairs, fetes and open gardens, plus talks to clubs, societies and schools.

We also have a variety of activities online, including competitions. Follow our social media channels for views of nature, blogs and stories.

Opportunities to Socialise: Join us for our Annual Wildlife Quiz usually in Keyworth in March each year. Helpers on the night are also appreciated.

Address:

Our activities to help nature tend to be centred within Keyworth village or wider Rushcliffe. We also have a variety of activities online.

Key Contact:

Jennifer Manning-Ohren

wildthingskeyworth@gmail.com wildthingskeyworth.teemill.com

facebook.com/wildthingskeyworth

Facebook messenger

Instagram: @wildthingskeyworth

Mental Health Level





Gender/

Varies

Cultures

Facilities: Location Dependent



















Getting Here:

Transport: Keyworth is accessible by bus from Nottingham.

We are always keen to receive photos, footage and thoughts on wildlife friendly actions and these can be emailed to us or posted directly to the Facebook page.



Hackett Lakes

Aim: The most satisfying fishing experience takes well-stocked waters, a peaceful location and an impressive catch record. At Hackett Lakes, we give you all this and more. Located less than 4 miles from Nottingham, we take you away from the crowds to enjoy perfect fishing on one of our two purpose-built fishing

Activities Available:

Over ten years old, our beautiful lakes are generously stocked with quality fish. In fact, since the year 2000, we have added over 17,000 carp.

As well as some of the most popular fishing spots in the Nottingham area, we offer convenient parking facilities and even the chance to win some big prizes for your fishing skills.

We welcome all at our lakes, we have fishing pegs that are accessible for

We welcome fishing clubs as well as individuals. So if you're looking for great fishing and excellent amenities, all in an unspoilt setting that's handily close to Nottingham, you'll find everything you're looking for at Hackett Lakes.

Opportunities to socialise:

We welcome fishing clubs, and our friendly baliffs are always on hand to offer advice and a chat.

We give the opportunity to be out in the open air and being surrounded by like minded people with a common interest in fishing quite naturally allows social interactions.

Address: Hackett Lakes, Adbolton Lane, Holme Pierrepont, Nottingham **NG12 2PW**

Key Contact:

Name: Sally Hackett - secretary Email: hackettlakes0@gmail.com

Phone: 07400924279

Web: www.hackett-lakes.co.uk/

Mental Health Level





0-1

Mixed age/gender

Varies

Facilities









Transport: Parking is available. It is also accessible by foot and bike





Friends of Sharphill Wood



Address: Entrance to the wood is accessed from the southern end of Peveril Drive, West Bridgford

Aim: Our aim is to enhance Sharphill Wood Local Nature Reserve for the benefit of the local community and for flora and fauna.

Activities Available: We run monthly practical conservation work parties, usually on the fourth Sunday of the month. These typically involve tree and hedge planting, path and boundary maintenance, rubbish removal, and other tasks. We carry out nature surveys and also encourage other specialist groups to do so. We maintain and monitor around 25 nest boxes and report on their usage year by year. sharphillwood.org/about-us/

Some tasks are very physical (e.g. sawing, chopping, scything, lifting) and require a certain level of fitness and strength. Other tasks, such as planting of saplings, surveys, and helping with nest box inspections, are less so. Priorities, and therefore tasks, vary from month to month.

Unfortunately there is no access to the site for wheelchair users. The paths are not man-made, so can be very bumpy and muddy and difficult for anyone with mobility problems. Access to both the north and south entrances is an uphill climb, especially from the northern (most used as there is street parking) entrance.

Opportunities to socialise: Our Sunday work parties last all morning and we always take a short break for coffee, which volunteers bring themselves. We have a social evening in a pub in December.

Key Contact:

sharphillwood@yahoo.co.uk sharphillwood.org





Cultures



0-1

6-12

Facilities:



Transport: There is street parking on Peveril Drive. The nearest bus stop is on Boundary Road (Nottingham City Transport buses 8 and 9)



St Paul's Church 'No Boundaries' Community Garden

Aim: Our developing 'No Boundaries' Community Garden is next to the church grounds and is for growing edibles used in the café and creating a space for everyone to enjoy.

Activities available:

'No Boundaries' is open for anyone to visit and see how the crops are growing, and we use the fresh produce for our social eating projects and café.

Gardening drop-in session on Fridays, 2-4pm April to September (with refreshments in the café at 3.30pm). No need to book, just come along.

Social Supermarket every Monday 10.30am-12pm: Redistributing surplus food to reduce waste.

Please see our Facebook page for opening times and events.

Opportunities to socialise: The Church has a community café, Café on the Corner, this is a welcoming and inclusive space. We are here for anyone who wants to 'take a moment' for themselves or with friends.

Address: St Paul's Church, Boundary Road, West Bridgford

Key Contact:

0115 945 2019

st.paulschurch@outlook.com facebook.com/people/No-Boundaries-Community-Garden/100088459189958/ facebook.com/BoundaryRoadCafe

Mental Health Level





0-2

Mixed Gender/ Cultures

Varied

Facilities:



Transport: There is free parking for visitors in the church car park, or we are a short walk from Stanhome Drive bus stop for the NCT number 8 or 9 bus.





Greenies Allotment

Aim: Lady Bay 'Greenies' is a local community of gardeners. The Community Allotment available for all residents of Rushcliffe preventing and alleviating mental and physical ill-health.

No previous experience of gardening is necessary since there are experienced gardeners within the group who can guide you.

There are no joining fees or subscriptions.

Sunday afternoons and occasionally during the week. Members can work on the field at anytime though.

Activities Available:

Gardening for your wellbeing.

Growing fruit and vegetables organically on a large field that is part of the old Simkins farm in Lady Bay.

As well as digging, sowing, weeding and cropping, we make compost bins, mend fruit cages and cut back overhanging trees.

Opportunities to socialise: We also have social events such as a sweetcorn BBQ at the field and other seasonal gatherings. If you want to find out more about us or just to have a guided tour of the field, please get in touch with John.

Address: Lady Bay, Old Simkins Farm, NG2 5AS

Key Contact:

John 07973614344 ladybay.co.uk/greenies.html

Mental Health Level





0-1

Mixed Gender/ Cultures

Varied

Facilities:



Transport

Nottingham City Transport Number 11 bus serves Lady Bay.



Friends of The Hook Nature Reserve

Aim: Friends of The Hook help to look after this Local Nature Reserve by protecting, maintaining and enhancing it for the local community and for flora and fauna.

Activities Available:

Work parties: We have a monthly working party on the first Sunday of the month, meeting 2pm at the Mona Road entrance of The Hook (junction of Holme Rd and Mona Rd).

Activities vary according to the time of year but include: tree planting, seed sowing, caring for the Community Orchard, watering trees and plants, looking after the wildlife pond..

Education Activities: We also run activities such as a Moth Watch, Bird Walk, Wildflower Trail.

Activities are posted on our Facebook page.

Activities would be suitable for hearing impaired people. However, the uneven paths and difficult terrain make it unsuitable for wheelchair users or those with restricted mobility.

Opportunities to Socialise: The working parties are friendly and welcoming, but we do not have social gatherings.

Address:

The Hook Nature Reserve, Holme Road, Lady Bay, West Bridgford

Key Contact:

friendsofthehook@gmail.com 0115 9745524

<u>friendsofthehook.org.uk</u> <u>facebook.com/friendsofthehook</u>

Mental Health Level

Mixed

Average Group Size

0-1

Mixed Gender/ Cultures

8-10

Facilities:





Transport

Nottingham City Transport Number 11 bus serves Trent Boulevard.





Wild and Wonder

Aim: The aim of Wild and Wonder is to encourage more people in the community to connect to nature to improve health and wellbeing.

We focus on encouraging engagement from demographics who are more likely to be experiencing social isolation and loneliness, perhaps due to physical or mental health difficulties or age-related barriers.

Through engaging in nature-based mindfulness and craft activities in groups, participants are also able to meet and chat to new people in a gentle, open social environment.

Activities Available:

Nature-based Wellbeing Session:

These sessions usually involve Forest Bathing and Nature Crafts open to the general public once a month.

Sessions usually take place on Saturdays at 1pm for 90 mins - 2.5 hours, depending on the individual session.

Information for each event will be updated on my Facebook page with all timing, date and sign-up details.

Also available to run sessions throughout the week with specific groups upon request.

All sessions are open to everyone: there is no prerequisite of knowledge needed. The sessions involve a mix of sitting, laying and slow walking, and all elements take place

Accessibility - the site is located 650m from meeting point / car park, along flat terrain, which includes gravel, short grass and woodland.within a small area and are entirely optional.

Forest Bathing involves sensory cues, so some elements may exclude those with hearing/sight issues - if I am aware that this affects a member of the group, I will adapt the session to exclude those elements.

We also run other sessions too including: nature crafts, family / kids sessions (family friendly) and identification walks.

Opportunities to socialise: At the end of every session, we will share a cup of tea together and chat about our experiences. The Forest Bathing itself is performed predominantly in silence, however the nature crafts elements are a fantastic opportunity to learn something new / get creative whilst also chatting to other participants.

All sharing with the group is optional of course.

Address:

Rushcliffe Country Park, NG11 6JS in a private section of woodland.

Key Contact:

Name: Poppy Wildman - event facilitator Email: wildandwondernotts@gmail.com

Phone: 07848 690334

Instagram: @wildandwondernotts **Facebook:** @Wild and Wonder







0-1

Mixed Gender/ Cultures

0 - 15

Facilities





Transport:

Parking is £1.50 for 3 hours or £3 all day. Rushcliffe Country Park is also accessible by bus.





West Bridgford Canal Preservation Group (WeBCan)

Aim: WeBCan is a community group which has been established following the public meetings which were attended by hundreds of local residents after the drying out of the Lady Bay and part of the Gamston sections of the canal during the drought in summer 2023.

WeBCan's management committee comprises three local councillors and representatives from the Gamston & Holme Pierrepont Parish Council, and the community associations of Abbey Park, Lady Bay, and Central West Bridaford.

Our aim is to try to reduce the dominance of reeds in the Lady Bay and Gamston stretches of the Canal which blocks the flow of water.

Activities Available:

Work Parties

The work parties typically take place on Wednesday and Sunday evenings (6pm -7pm during the summer, or earlier during other times of the year).

Our activities mainly comprise a series of reed-pulling on the Grantham Canal in Lady Bay and Gamston. No prior knowledge is required. There are jobs available for all, irrespective of physical ability.

However, participants need to be confident around water, and willing to attend a First Aid Course if this is deemed necessary.

Opportunities to socialise: The sessions usually only last an hour. However, we always work in groups and non-canal conversation is constant. We have approximately 4 social occasions per year.

Address:

The Lady Bay and Gamston sections of the Grantham Canal (NG2 5DG to NG2 6NA = adjacent roads to the section of the canal)

Kev Contact:

Name: Paul Abel, Joint Chair Email: paulabel@ntlworld.com

Phone: 07973 169820

Web: www.abbeyparking.com/webcan-

updates







0-2

Mixed Gender/ Cultures

6 - 8

Facilities:













Transport

It is on the bus routes which run along Radcliffe Road.







Radcliffe Community Garden



Address: Radcliffe Allotments, Lees Barn Road, NG12 2DT (between Nottingham Road and the A52, near to RSPCA)

Aim: To engage our local community in the whole 'soil to plate' experience, whilst meeting new friends and having fun. No gardening experience is necessary and all tools are provided. We want to spread the word about the satisfaction of 'growing your own', and in particular for those who don't have their own garden space, or who want to learn what they can do in their own garden. A key aim is to be a friendly group for those who may be socially isolated and/or want to meet new people.

Key Contact:

radcliffecommunitygardens@hotmail.com 07778324924 - Jo Kemp facebook.com/radcliffecommunitygardens

Activities Available:

We encourage a co-operative approach to growing, where everyone's ideas are shared and the skills and experience they bring are valued. Volunteers will learn and share skills and make new friends as we sow, plant, maintain, harvest and get to taste some of the produce we grow. What's more we hope volunteers will feel a great sense of achievement knowing that we're providing great fresh food for the benefit of village residents who look forward to the wonderful Sunday lunches provided by Radcooks volunteers.

Tuesday mornings from 9:30-11:30 and the first and third Saturdays of the month (9.30-12.30)







0-2

5-10

Facilities:











Transport: Limited parking available, Trent Barton bus stops at **RSPCA**

Friends of Cotgrave **Country Park**

Aim: The FoCCP is a group that meets most months to discuss and influence the maintenance and development of Cotgrave Country Park. One of the youngest and biggest country parks in Nottinghamshire it boasts great countryside and wildlife.

Activities Available: Wellbeing Walks Rushcliffe group runs a "move and mingle" walk in the park every Friday. Walks are free, never longer than 90 minutes.

Volunteer Task days

Volunteer Warden

Friends of Cotgrave Park membership

Opportunities to socialise: We run a range of community event throughout the year and the group holds several meetings each year. New faces are always welcome, no need to book, just come along!

Address: Cotgrave Country Park, Hollygate Ln, Nottingham **NG12 3HE**

Key Contact:

foccp.sec@gmail.com

cotgravecountrypark.co.uk

facebook.com/FriendsOfCotgraveCountryPark







0 - 1

Cultures

Facilities:











Transport: Car park available





FarmEco



Address: Home Farm, Lodge Lane, Screveton, Nottingham NG13 8JL

Aim: We are a community farm in rural Nottinghamshire aimed at reconnecting people to the land and environment. Our ambition is to be a hub for our community providing a safe, supportive and inclusive place where people can experience the health and wellbeing benefits of nature and growing together.

Activities Available:

Nature Care Course - A 6 week self care programme in a small supportive group where we'll be taking part in nature-based activities, mindfulness practice and personal development.

Creative Nature Walks for Wellbeing - Connect with nature, take a gentle walk and enjoy nature-based art activities.

Volunteer days - Join our friendly volunteering group who get involved in the many tasks needed to look after nature and the farm. There is a something for everyone whatever your experience or ability.

Other projects include Men in Sheds and Women in Sheds.

See website for more details and dates.

Opportunities to socialise: Sessions allow for socializing during activities and, where possible, end with a cup of tea and a chat.

Key Contact:

Email: info@farmeco.co.uk Website: www.farmeco.co.uk Instagram: instagram.com/ farmeco_today

Facebook: facebook.com/farmecoNG13







0-2

age. Gender/ **Cultures**

6-10

Facilities













Transport: Parking available



Cotgrave Community Garden

Aim: We are a community food and cut flower garden. Our aim is to support and encourage a healthy community through reconnecting to nature and the food we eat.

We hope to encourage improved physical and mental health by using food growing and gardening as a purposeful activity, resulting in fresh seasonal food for the community.

We also aim to increase biodiversity and raise awareness of environmental and wildlife conservation.

Activities Available: We have general volunteer gardening session we work on the garden, sowing, harvesting, watering, picking flowers and arranging, weeding.

Open days, volunteer sessions, events and workshops are available on our social media. No experience or level of fitness needed.

We have a wheelchair ramp into the garden and our paths are woodchip and are 2m wide. So far they haven't proved a problem for wheelchair users and pushchairs.

We have various heights of raised beds with wide paths between each raised bed to provide space. We also have work benches of various heights in the polytunnel, with a double door entrance. We have a long path from the car park to the garden which can be off-putting.

Opportunities to socialise: You can join us to garden and harvest food, or bring a picnic and enjoy the surroundings. Address: Cotgrave Community Garden, Cotgrave Welfare Scheme, Woodview, Cotgrave, NG12 3PJ

Key Contact:

cotgravecommunitygarden@gmail.com 07851 786115

Facebook / Instagram @cotgravecommunitygarden







0-1

Gender/ Cultures

Up to 15

Facilities













*We do not have access to the toilet on site but we have an agreement with the leisure centre across the road who are happy for gardeners to use their facilities.

Transport: There is a bus stop just outside the garden and a large car park with disabled spaces.





Wilwell Farm Cutting Nature Reserve

Aim: To manage the Wilwell Farm Cutting Nature Reserve for the benefit of the local community on behalf of Notts Wildlife Trust.

Activities Available:

Helping at the monthly Reserve Work Parties.

Other practical activities will vary depending on the time of the year. Paths are narrow and uneven for stretches. It is also steep at one point and the work parties often operate on uneven terrain/wooded/marshy areas therefore is not suitable for someone with significant mobility issues. Lesser issues may be possible so please contact for further information. Please contact for more information on available activities and accessibility.

Opportunities to socialise:

Work parties normally include a break and we suggest bringing a drink and bite to eat. Sometimes the work is spread out or we might be working together.

Occasionally someone will spot something of interest and we will come for a look. Once a year we usually do a "management walk" in the spring summer so volunteers can look at the reserve during the growing season and see why they do what they do. We also run guided wildlife walks round the reserve occasionally. We also keep in touch with regulars via email about the reserve and things that have been seen.

Address: Entrance track on the B680 between Ruddington & Wilford just before the ring road bridge. Post Code for approx location is NG2 7UT

what3words = home, news, fuzzy

Key Contact:

gordon.dyne@gmail.com 0115 8784842

southnottswildlife.org.uk

Mental Health Level





0-1

Gender/ Cultures

Varied

Facilities



Transport:

There is parking and limited public transport to nearby the No 3 bus (Nottingham City Transport)



Grantham Canal Society

Aim: Within the Grantham Canal Society a number of teams are actively working to bring the canal back to active life

Activities Available:

Workparty: grass cutting, painting, bricklaying, mechanical engineering, tidying, marquee/gazebo erecting & more, this often involves travelling along the canal in their 1934 vintage narrowboat.

Major Projects Team: Lock restoration/rebuilding plus other projects such as slipway building

The Learning Team: reach out to schools and community groups, mainly along the canal corridor.

Skipper / Boat Crew: Crew the trip boat 'The Three Shires' Learn how to safely operate the boat or serve up the refreshments to the trippers.

Publicity Community & Events: Publicity takes on many forms, from writing and sending out press releases, feature writing, radio interviews, talks & presentations, social media, website updates, organising events – to attending shows with the society's Information Stand. Don't worry if you feel you don't have the knowledge to engage with the public at shows – none of us did when we started – we won't leave you alone with the stand!

Address: Locations along the canal

Key Contact:

volunteer@granthamcanal.org
granthamcanal.org/v17/
facebook.com/granthamcanalsociety/

Mental Health Level





0-2

Mixed Gender/ Cultures

3-15

Facilities



Transport: Location dependent.

Opportunities to socialise: Most roles involve time to stop and have a chat.





Cotgrave Diamond Welfare Angling Club

Aim: We aim to increase the variety of fish within the lake stocking each year and to provide accessible fishing.

Activities Available:

Fishing - 36 pegs around Heron lake, & 8 double platforms for disabled anglers.

Regular Saturday and Sunday club matches are held throughout the year on the lake all are well attended resulting in good weights for the anglers.

Transport: There are three car parks for members to use around the lake.

Address: Cotgrave Country Park

Key Contact:

07939 144471

cotgraveanglers@gmail.com dave381brown@hotmail.co.uk cotgraveanglers.com/p/cotgraveanglers.html







0-2

5-6

Facilities













Transport: Car park available

Friends of Bingham Linear Park

Aim: To maintain and enhance the biodiversity of the local nature reserve and to look after it for the users of the park.

Activities Available:

In the period Oct-March we carry out conservation work party activities such as scrub clearance, tree thinning, path clearing etc.

In the period April - Sept we monitor the wildlife especially birds and butterflies. There are regular activities planned, usually on 3rd Sunday of each month. We also have volunteering opportunities for Duke of Edinburgh students. Children need to be accompanied by a responsible adult. Details of activities are published on Facebook.

Opportunities to socialise: We love to chat as we walk and work. We have an annual meal out and meet monthly to discuss activities.

Address: Bingham Linear Park, Tithby Road Bingham NG13 8GP

Key Contact:

<u>Linear_park@hotmail.co.uk</u> 07979 355413

friendsofblp.org.uk/ facebook.com/BinghamLinearpark

Mental Health Level



Average Group Size

0-1

Gender/ Age

Up to 6

Facilities









Transport: Regular trains/buses to Bingham. Street parking available nearby.





Cropwell Community Garden Club

Aim: Our aim has been to turn 'the dumping ground' into a beautiful garden growing local food and flowers, supporting wildlife, and for our rural communities to access horticultural activities/events. We use agroecology and no-dig methods to help build healthy soil and work towards creating a better local food system.

Activities Available:

We offer gentle gardening activities including watering, planting, harvesting, seed sowing and seed saving. Other seasonal tasks may include spreading woodchip on paths, mulching growing beds, planting soft fruits and spring bulbs, and composting. We also enjoy creative garden art activities that will bring colour to the space (e.g. painting water butts, making insect hotels).

Weekend dates, open days, and workshop events are published on our website and social media.

An area of the garden has been built with wheelchair use in mind, including a wheelchair accessible table and raised bed (however we can only accommodate 1 wheelchair user per session).

Opportunities to socialise: We always stop for tea.

Address: The Plough Inn, Main St, Cropwell Butler, NG12 3AB (entrance through pub car park)

Key Contact:

Name: Xanthea Heynes

Email:

cropwellcommunitygarden@gmail.com

Web:

https://cropwellcommunitygarden.cargo.site/ Facebook: @cropewll community garden Instagram: @cropwellcommunitygarden







0-2

Gender/ Cultures

1-10

Facilities







Getting Here:

Accessible by foot and bike, including from Cropwell Bishop and Tithby.

Parking is sometimes available at the pub car park, but more parking is available in the village.

Cropwell Butler is located on 33 bus route from Nottingham City, Bingham, and Radcliffe on Trent.





Friends of Cotgrave Country Park

The Friends of Cotgrave Country Park are a registered Charity Group made up entirely of local volunteers who help maintain, protect and develop the park environment for the public and the wildlife that lives within it. The park is owned and managed by Nottinghamshire County Council, and the Friends Group work alongside the council. Anyone is welcome to join the Friends Group, and there are a variety of ways in which you can get involved.

Activities Available:

- Carrying out essential maintenance and conservation tasks in the park every month throughout the whole year. Dates are published on our Website and on FaceBook. Tasks can be tailored to suit age and ability. No prior training is required, and all tools and equipment are provided.
- Organising events in the park such as Family Fun days, conservation surveys, litter picks and tree planting or hedge laying. Come and have a go at something new in our beautiful wild park
- Putting on a selection of educational and fun guided nature walks, for all the family, such as; fungi, wildflowers and butterflies, morning bird song, bat walks, tree studies. You are welcome to join in.

Children must be accompanied by a parent or guardian.

Many members of the Friends Group are also volunteer wardens or often attend task days.

Look on our website or Facebook page for more details. If you'd like to get involved in helping improve the park then we would love to hear from you - everyone is welcome! To find out more about the ways you can help or join us, please contact our secretary

Opportunities to Socialise:

We have a group get together on alternate months, on the last Tuesday of the month, at 7pm in the Cotgrave Methodist Church Hall. We have a cup of tea and cake and chat about all things to do with the park. Sometimes we may have speakers on topics of nature and conservation, or other local groups may join us to share their plans and request volunteering support.

We have an annual meal out just after Christmas.

We are planning more social activities all the time such as picnics in the park.

Even working together in the park to maintain the paths and accessways is a team effort and a social activity as we are a friendly bunch and will always stop for tea and biscuits and have a chat.

Address: Cotgrave Country Park, Hollygate Ln, Nottingham **NG12 3HE**

Key Contact:

foccp.sec@gmail.com cotgravecountrypark.co.uk facebook.com/FriendsOfCotgraveCountryPark







Gender/ **Cultures**



9 - 12

Facilities:











Getting Here:

The Trent Barton "Cotgrave" service from Nottingham or West Bridgford has a stop for the country park at Morkinshire Lane. Leave the bus to the left and take the next right turn into Mill Lane and follow signs to the park.

Alternatively, the Nottsbus ECOconnect 33 service has a stop at the corner of Harvest Drive and Yew Tree Road, which is only 2 minute walk from the country park. This bus can be taken from Nottingham, West Bridgford or Gamston. In the opposite direction, the bus starts in Radcliffe-on-Trent and calls at Upper Saxondale, Cropwell Butler and Cropwell Bishop before reaching Cotgrave.

There are also 2 free car parks, the main one on Hollygate Lane (NG123HE) and a smaller one, Canal Car Park, at the other end of the park on Main Road (NG123HB)





Trent Bridge Community Trust

(TBCT is the charity of Nottinghamshire County Cricket Club)

Aim: Trent Bridge Community Trust Overarching aim 'Our mission, quite simply, is to provide a sporting chance to disadvantaged people in Nottinghamshire.'

We believe in providing inclusive opportunities where everyone feels valued, respected and empowered.

We use sport and physical activity to:

- Increase self-esteem
- Build confidence
- Improve fitness levels
- Meet new people

We provide:

- Safe and supportive environments
- Mental health and wellbeing support
- Inclusive social and sporting activites
- A cuppa, chat and a biscuit or two!

Sessions involve a mixture of mental wellbeing activities, workshops and support in combination with physical wellbeing activities, ranging from dancing, circuit training, guided gym work, seated and adaptive exercise, aqua aerobic sessions, yoga and mindfulness activities.

Tuesday 1:30-3 The Lenton Centre Thursday 10:30-12 Cotgrave Leisure Centre

Forget Me Notts

Free sport and social sessions for people living with dementia and their carers.

Forget Me Notts is Trent Bridge Community Trust's Dementia-based project. These weekly sessions provide the opportunity for social and sporting activities for those living with dementia and their carers, working to reduce social isolation, encourage physical activity and provide support to those directly and indirectly affected by dementia.

A typical session involves a mixture of social activities like bingo, a weekly quiz and chat, sporting activities including golf, indoor bowls, indoor curling, dance based exercise, and chair exercise, as well as the opportunity to connect with individuals in a similar situation and professionals in the field of dementia. View the latest Forget Me Notts calendar.

Opportunities to socialise: Sessions are part exercise, part discussion with half an hour for refreshments/chat at the end. Address: Rushcliffe Arena, NG2 7HY

Edwalton Golf Club, NG12 4AS

Cotgrave Leisure Centre NG12 3PJ

Trent Bridge Café, NG2 6AG

The Lenton Centre, NG7 1RQ

Key Contact:

Olivia Mackie -Olivia.mackie@trentbridge.co.uk View their website.



Gender/ **Cultures**



0-2

10-20

Facilities













Transport: Car parking is available, location dependent.





Nottinghamshire Wildlife Trust South Notts Local Group (SNLG)

Aim: South Notts Local Group (SNLG) is Nottinghamshire Wildlife Trust's members' group in Rushcliffe working to promote nature conservation.

Activities Available:

Winter Wildlife Talks Programme: Zoom-based talk each month from October to March inclusive. Talks start at 7pm until 9pm.

Out and About Programme: Regular guided walks throughout the year, but mostly in Spring and Summer, at various sites across Rushcliffe led by one or more local expert(s).

Work Parties: Regular parties, led by a site warden or similar, work at local nature reserves to maintain and sustain the sites. Parties meet on a regular basis, generally monthly throughout the year.

Activities are open to all, subject to children being accompanied by a responsible adult, and wheelchair users and those with hearing/sight issues being accompanied by an adult familiar with their condition (where appropriate) and subject to a positive health and safety risk

Please contact for more information on available activities and accessibility.

Opportunities to socialise: SNLG does occasionally organize a quiz to which all are welcome

Address: Nottinghamshire Wildlife Trust, The Old Ragged School, Brook Street, Nottingham, NG1 1EA

Key Contact:

southnottswildlife@gmail.com 07443870963

southnottswildlife.org.uk

Mental Health Level





0-2

Gender/ **Cultures**

Varied

Facilities









Transport:

Generally by car but most accessible by bike and on foot (for those living nearby) and by bus



Streetwise

Aim: We have over 35 years of experience caring for the borough of Rushcliffe and Nottinghamshire.

Across Rushcliffe, operations include maintaining open spaces including Rushcliffe Country Park, public toilets, car parks, cemeteries, sports fields and play areas.

Activities Available:

Litter Picking

To help and support Litter Picking in the community we organise litter picking events and projects with walking groups.

Opportunities to Socialise:

We can provide support and refreshments for large volunteer events.

Address: Unit 10 Moorbridge Road, Moorbridge Industrial Estate, Bingham, Nottingham, NG13 8GG

Key Contact:

Rebecca Sanderson

rsanderson@rushcliffe.gov.uk

07814 386 871

rushcliffe.gov.uk/streetwise

Mental Health Level



Average Group Size

Mixed Gender/ Cultures

Varies

Facilities:



Location dependent - events are accessible via transport links in each area





Notts Guided Walks

Aim: To showcase the vast number of walks and activities available across Nottinghamshire, to encourage people to get outdoors, promote walking and let people know about the great areas and sites our area has

At Notts Guided Walks, we have a website, yearly walking programme and printed booklet containing numerous guided, self-guided and wellbeing walks being offered across Nottinghamshire. Almost all our walks and events are free to attend.

Activities Available:

Guided, Self-Guided and Wellbeing Walks

Wildlife & Nature Events

Things to note: Some walks and activities offered by Wellbeing Groups are appropriate for people with additional physical needs. For more details, please visit our website.

Opportunities to socialise: Many walks offer the opportunity for people to chat, and we often have social gatherings at pubs or cafés for refreshments.

Address: Activities take place at various locations across Nottinghamshire.

Key Contact:

nottsrow15@outlook.com 07719 827 808 nottsguidedwalks.co.uk







10-12

Facilities





Transport: Dependent on location. The starting points for all our walks and events are listed on our website. We try to encourage public transport wherever possible.



Pilates 'Bring Baby'

Aim: Providing Pre and post natal fitness classes Nottingham area.

Activities Available:

Buggy park fit outdoors

Pilates 'bring baby' indoors and online classes. Classes delivered by a qualified and experienced postnatal fitness instructor.

1-2-1 or Group sessions available

Opportunities to socialise: Yes in group sessions.

Address: Various Locations

- Cotgrave Country Park
- Ruddington Buggy Park
- Colwick Park
- Gedling Country Park
- Online

Key Contact:

lindsaymarieparker@hotmail.com 07531 813624

Mental Health Level





0-2

Female classes

Small groups

Facilities (depend on location)



Transport: Car park available





Rushcliffe Move and Mingle Wellbeing Walks

Aim: Rushcliffe Move & Mingle Wellbeing Walks offer free, safe and sociable walks with trained leaders to improve your health and wellbeing supporting you to get active and stay active. Walks last from 30 to 90 minutes to suit your ability and level of fitness. We offer walks in 5 Rushcliffe locations each week: Lady Bay, Rushcliffe Country Park, Radcliffe on Trent, East Leake and Cotgrave Country Park.

No need to book: if coming for the first time please arrive 10 minutes early to complete a short registration form. No dogs please, except Assistance Dogs.

Activities available:

Tuesday 11.00am Poppy & Pint pub off Pierrepont Road, Lady Bay, West Bridgford. Walks of about 90 minutes along the River Trent and round Holme Pierrepont. Options to turn back for shorter walks. Meet on the pub car park by the tennis courts.

Wednesday 10.30am Rushcliffe Country Park, Ruddington. Meet on the path by the lake about 50 metres to the left of the visitor centre. Choice of walk to suit your fitness and ability level, from 30 mins walk around the lake to a longer walk of about an hour.

Thursday 10.30am Radcliffe-on-Trent, meet in front of Grange Hall, Vicarage

A friendly group led by Radcliffe locals. All abilities welcome to join us. Village walks to suit your fitness level from 30 minutes to up to an hour.

Thursday 1:30pm Meadow Park, East Leake.

Meet by the Millstone Sculpture at the south access point to the park next to the playing fields. Join us for 30 minutes of fresh air, a chat and some gentle exercise on paths in the park.

Friday 2.00pm Cotgrave, meet by Rose & Crown Pub, Main Road. Meet by the pub car park to walk for about an hour around Cotgrave Country Park. Options to turn back for shorter walks.

Opportunities to socialise: People socialise during the walks. There may be the opportunity for people to stay for a drink/food after the walk, depending on location.

Address:

Lady Bay, Rushcliffe Country Park, Radcliffe on Trent, East Leake, Cotgrave

Key Contact:

For Lady Bay, Rushcliffe Country Park or Cotgrave: Duncan 07969 330846

Simon 07976 631194

For Radcliffe: Kathy 0115 9334863

For East Leake: Anne 07913 328971

rushcliffemandm@gmail.com ramblers.org.uk/go-walking/wellbeingwalks-groups/ramblers-wellbeingwalks-rushcliffe







Cultures

10-20

Facilities (depend on location)



Transport: Location dependent.





Rushcliffe Ramblers

Aim: We are the local Rushcliffe Ramblers group, part of the national ramblers and the Notts Area group.

We open the way for everyone in our local community to enjoy the pleasures of walking.

Activities Available:

Guided Walks

We organise guided walks of varying lengths mostly in the countryside, every Sunday and sometimes midweek

Our guided walks are usually of between 5 to 12 miles.

Everyone is very welcome to join us on our walks and is assured of a warm welcome. It is advised participants need to be able to walk the distance advertised.

Opportunities to Socialise: We are a very friendly group: midweek walks are often followed by an optional pub lunch; we organise social events such as croquet and evening talks; and twice a year we go away for a walking weekend holiday.

Address: Walks in Nottinghamshire, Leicestershire and Derbyshire, usually within an hour's drive of West Bridgford.

Key Contact:

Mike Stock, Chair chair@rushclifferamblers.org 0115 986 1345

https://www.rushclifferamblers.org/ https://www.facebook.com/RushcliffeRam blers







0 - 2

Gender/ Cultures

10 - 20

Facilities:



Getting Here:

Some walks are accessible by public transport but many require a car. We encourage car-sharing and help with providing lifts for those who require them.







Nottinghamshire County Council Green Spaces

Aim:

Countryside volunteering opportunities

Activities Available:

The typical conservation tasks that you may be involved with include:

- Weed-pulling
- Clearing rights of way
- Tree maintenance
- · Pine-pulling on heathland
- · Litter clearing.

Address:

Bestwood Country Park
Sherwood Forest
Rufford Abbey
Cotgrave Country Park
Daneshill Lakes LNR
Greenwood Community Forest
Moor Pond Wood
Southwell Trail

Woodlands and Coach Wood Green, Shireoaks

Contact details for various locations:

nottinghamshire.gov.uk/planning-andenvironment/countryside-and-greenspaces/countryside-volunteeringopportunities



The Derbyshire & Nottinghamshire Entomological Society (DaNES)

Aim:. To promote the study and recording of moths, butterflies, insects and Land Arthropods within Nottinghamshire & Derbyshire.

The society is also, the Nottinghamshire moth group and is home to the County moth recorders. Moth trapping and other events are run throughout the summer months.

Activities Available:

Outdoor activities run May – September and can be found here:

danes-insects.org.uk/events.htm

Current annual membership rates are:

- •Ordinary Membership £12.00
- •Family Membership £15.00
- Life Membership £200.00 (individuals only)

Opportunities to socialise: 150 members event at Shipley in July Brackenhurst in November showcase

Address:

Various locations

Key Contact:

russell.nevin@sky.com 01623 721422

danes-insects.org.uk/events.htm







0-2

4-12

Facilities

Site dependent

Transport:

Location dependent





waterways.

Canal and River Trust -Waterways and Wellbeing **Programme**

Aim: To help people to become healthier, happier and support their

mental and physical health by engaging in activities on or around the



Address: 11-13 Hockley, Nottingham NG1 1FH

Key Contact:

0758696975

carol.burrell@canalrivertrust.org.uk canalrivertrust.org.uk/about-us/ where-we-work/east-midlands/ social-prescribing-in-nottingham



0-2



Average Group Size

Cultures

8-15 Activity dependant

Activities Available:

There are many fun and interesting things to do along our canals and rivers, such as Canoeing, Stand Up Paddle Boarding and Narrowboat Experiences. We also offer guided cycling and walks, arts & crafts, planting, growing, foraging. Activities depend on the time of the year. Please visit our website for more information.

All referrals are looked at by a Community Wellbeing Coordinator and call made to have a chat before joining activity.

We encourage people to come and have a look at the activity and meet the instructors and staff beforehand if possible.

No specific level of fitness required; however people will be assessed on an individual basis for paddle activities.

Opportunities to socialise: There is usually the opportunity to have a warm drink and a chat after the activities at a local café or other venue, depending on where the session takes place.

Facilities depend on location and activity











Transport: Locations vary, so transport options and parking facilities will depend on what it available for each site.



RideWise

Aim: RideWise is an East Midlands based charity, working nard to make a difference to our communities, businesses and lives by improving the way we travel.

Helping people discover the freedom and joy of cycling and walking, by offering skills related workshops, bike repairs, second-hand bike sales and cycling lessons.

In addition, they support businesses and local authorities across the region as Active Travel consultants.

For more information visit the RideWise website.

Address: Various locations in **Nottingham**

Our office is based at The Lenton Centre but we deliver services at many locations around Nottinghamshire and beyond.

Facilities vary by location











Transport:

Location dependent





parkrun

Aim: parkruns are free, weekly, community events all around the world. You don't have to take part in the run you can volunteer to do the timings, be the last person in, help with the admin, cheer people on and much more. Saturday morning events are 5k and take place in parks and open spaces. On Sunday mornings, there are 2k junior parkruns for children aged four to 14.

parkrun is a positive, welcoming and inclusive experience where there is no time limit and no one finishes last. Everyone is welcome to come along, whether you walk, jog, run, volunteer or spectate.

Registration is completely free and only needs to be done once, whether you intend to walk, jog, run, or volunteer or do a combination of all these things!

Simply complete the registration form here: https://www.parkrun.org.uk/register, print your barcode or save it to your phone and head down to your local event.

Locations as of June 2022:

Beeston Belton House Bestwood Village Brierley Forest Clifton

Clumber Park

Colwick

Dukeries

Forest Rec + Junior

Gedling + Junior

Hucknall Junior

Long Eaton + Junior

Mansfield + Junior

Newark + Junior

Rushcliffe + Junior

Sherwood Pines

Shipley Country Park + Junior

Wollaton + Junior

Wirksworth Junior

Facilities vary by location





Transport:

Location dependent



The Ramblers

Aim: Nottinghamshire Ramblers are a local group of the national *Ramblers* organisation and we organise a range of walks to suit all abilities throughout the year.

We also support 14 friendly Groups offering a wide selection of walks catering for different locations, ages and abilities.

Activities Available:

Ramblers Walking group finder:

ramblers.org.uk/go-walking/group-finder

Ramblers group walk finder:

ramblers.org.uk/go-walking/find-a-walk-or-route

Opportunities to socialise: The Groups also have social activities and walking holidays, providing a chance to make new friends, have fun and get fit at the same time.

Address: Varied locations in Nottinghamshire.

Key Contact:

ramblers.org.uk/go-walking/ramblersgroups/areas/nottinghamshire-area nottsarearamblers.org.uk







0-2

Gender/ Cultures

Varies

Facilities vary by location





Transport:

Location dependent





aebal Leisure



Address: aebal Leisure, 14 Henson Lane, Radcliffe on Trent, Nottingham, **NG12 2JR**

Aim: Our aim is to help make the mainstream community a more inclusive and open minded place. We strongly believe that access to nature and wildlife is hugely important for good mental health!

Our support is aimed towards adults with mental health conditions, autism and learning disabilities so a home visit and informal assessment is Phone: 07591 555 858 required to join our activities

You can visit our website to complete an online referral form: www.aebal-leisure.com/contact-us

Activities Available:

We provide support for "adults at risk" so all our clients need to be registered with the service so we can complete all the necessary support plans and safeguarding paperwork. Generally each person is assigned weekly support hours with us and then they can use those hours to access a broad amount of activities including lots of outdoor nature based activities and animal and wildlife sessions.

These include:

Friday morning nature walks and bird spotting. We run 2 separate groups and frequent different country parks and green spaces each week.

Tuesday mornings we visit historical buildings such as Newstead Abbey, Beauvale Priory in Morgreen, Newark Castle.

Monday mornings and Wednesday afternoons we visit various farm parks and animal sanctuaries. This includes Pet a Pony therapy in Cotgrave, Tropical Birdland in Desford, Lanes farm Breaston, Floralands Lambley and many more venues.

On Saturdays we run roadtrip where we venture further afield to places such as the Peak District, Yorkshire Sculpture Park, coastal trips and donkey sanctuaries to name a few!

Read about our service mission: www.aebal-leisure.com/Missionstatement

Opportunities to socialise: There is usually the opportunity to have a warm drink and a chat after the activities at a local café or other venue, depending on where the session takes place.

Key Contact:

Name: Amy Nuttall - Service

Manager

Email: info@aebal-leisure.com

Web: www.aebal-leisure.com/

Facebook:

@AebalSupportNottingham Instagram: @aebalsupport









Varied

Facilities









Transport:

We provide car transport to and from all our activity venues. Wheelchair users are welcome however we can only provide transport for collapsible wheel chairs. Our clients are also able to meet at the various venues if they prefer and are capable of doing so.





Explore Rushcliffe's Green Spaces

Within Rushcliffe, there lies a wealth of green spaces, nature reserves and parks waiting to be explored and enjoyed by all.

Whether you're a seasoned hiker or simply looking to take a leisurely stroll, our local parks offer a range of pathways to suit every pace and preference.

In the following pages, you will find out more about the collection of green spaces scattered throughout Rushcliffe, along with walks nestled within Rushcliffe Country Park, Cotgrave Country Park and Holme Pierrepont offering opportunities to connect with nature and enjoy the great outdoors.

If you're interested in green spaces in Rushcliffe or would like to see more included in the book on your local area, we'd love your input for future editions of the Rushcliffe Big Green Book. Let's work together to showcase even more of our wonderful outdoor spaces. Get in touch to contribute at rushcliffebiggreenbook@gmail.com

Check out these recommended apps, designed to help you explore local walking trails with ease:






Арр	Description
AllTrails	AllTrails allows you to search for nearby walks, view trail maps, and read reviews from fellow hikers.
Walking App by Walking Britain	Provides access to thousands of walking routes across the UK, including detailed descriptions, photos, and interactive maps.
GoJauntly	GoJauntly offers a range of curated walks created by locals, along with features like route sharing and nature spotter tools.
Slowways	Slowways focuses on creating a network of walking routes that connect towns and cities, allowing walkers to explore the countryside at a leisurely pace.
GreenSpace NG	Explore green spaces around Nottinghamshire and find out more about different locations with interesting facts and photos. Add your own facts and photos to help the collection of green spaces to grow.

These apps offer a wealth of resources to help you discover and enjoy the beauty of walking in Rushcliffe and beyond. Download one today and start planning your next outdoor adventure!

Rushcliffe









Nature Reserves

Мар	Location	Description	More information
1	Bingham Linear Walk Access from Nottingham Road, Bingham	A 2½ km disused railway track that has been taken over by wildlife. Woodland and grassland habitats can be found supporting wildflowers and butterflies. Owned and managed by Bingham Town Council.	friendsofblp.org.uk See page 21 for Friends of Bingham Linear Park
2	Bunny Old Wood, Loughborough Road, Bunny, NG11 6QQ	An ancient deciduous woodland with animal and flower interest. Managed by Notts Wildlife Trust.	nottinghamshirewildl ife.org/nature- reserves/bunny-old- wood-west
3	Collington Common, Collington Way, West Bridgford, NG2 7LR	An area of amenity grassland converted to a wildflower meadow. Owned by Rushcliffe Borough Council.	collington- common.business.sit e
5	Dewberry Hill, Radcliffe-on-Trent Access is by the public footpath surrounding the site	Heath and wood, in an open space above Radcliffe-on-Trent. Managed by Radcliffe-on-Trent Parish Council.	
6	Gotham Nature Reserve Access is from the track next to the Gotham British Legion Club.	Flower rich pasture and scrub. Managed by Gotham Parish Council.	rushcliffewildlife.co.uk /sites/gothamsandba nks.html
7	Gotham Railway Walk	The disused gypsum mine railway has now become a delightful walkway maintained and owned by Gotham Parish Council.	
8	Grantham Canal	This disused canal runs from the River Trent near Lady Bay Bridge through to Grantham. Most of the canal has had the towpath restored and can be walked or cycled along. Many parts are important for a wide range of wildlife.	canalrivertrust.org.uk See page 27 for Canal & River Trust
9	Gresham Marsh Access from Wilford Lane	An area of pasture and marshland. Owned by the Environment Agency off Wilford Lane.	rushcliffewildlife.co.uk /sites/greshammarsh. html Parking may be available at Gresham Sports Pavilion or on Gresham Park Road.
11	Keyworth Meadow Nature Reserve, NG12 5AF Access is off Lings Lane.	A grassland and wetland site with good flowers and wildlife. Owned by Keyworth Parish Council.	keyworth- meadow.co.uk





Nature Reserves

Мар	Location	Description	More information
12	Langar Village Pond	A traditional village pond adjacent to the Unicorns Head Public House.	
13	Large Green and Little Green, Car Colston	Areas of traditional common land within the village. Access is via roads and public footpaths.	
14	Lily Ponds, Radcliffe-on-Trent	An area of ponds and meadow below the river cliffs.	rushcliffewildlife.co.uk/ sites/lilyponds.html
17	Naturescape Visitor Centre, Coach Gap Lane, Langar, NG13 9HP	44 acres of commercial wildflower beds, hedgerows, demonstration gardens, meadows, pond and marsh and wildflower sales.	naturescape.co.uk
18	Orston Millennium Green, Orston NG13 9NL Access from Smite Lane, just after crossing the Smite Road bridge.	Meadows, woodland and streamside.	orstonparish.co.uk/co mmunity/clubs/orston -millennium-green
19	River Cliffs, Radcliffe on Trent, NG12 1AR Access from Rockley Park, Park Road.	A walk following the top of the river cliffs. Mostly tarmac and flat.	radcliffeontrentwwl.or g.uk/rockley- memorial-park
21	Sharphill Wood, Edwalton Accessed from Landmere Lane, Peveril Drive and Old Lane, adjacent to Wilford Cemetery.	A mature mixed deciduous woodland with plant and wildlife interest. Owned by Rushcliffe Borough Council.	sharphillwood.org See page 15 for Friends of Sharphill
22	Sheldon Fields, Cropwell Butler Access off Main Street	Sports field surrounded by a large area of grassland and woodland habitat.	
23	Skylarks, Adbolton Lane, Holme Pierrepont, NG12 2LU	A complex of former gravel pits that have been transformed into an attractive reserve with much to see year round. A wetland site with a good range of plants and birds and other wetland species. Owned by Notts Wildlife Trust.	nottinghamshirewildli fe.org/nature- reserves/skylarks
24	Springdale Wood, East Bridgford Lies between the Medical Centre and Springdale Lane	A new native woodland planted on farmland in 1999, off Springdale Lane. Managed by Friends of Springdale Wood.	rushcliffewildlife.co.uk/ sites/springdalewood. html





Nature Reserves

Мар	Location	Description	More information
25	Sutton Bonington Diamond Wood	71 acres of new woodland planted for Queen Elizabeth II's Diamond Jubilee with a diverse mixture of flowering meadows	nottingham.ac.uk/sustainab ility/grounds/diamondwood .aspx
26	Sutton Bonington Meadow and Spinney	A 10 acre site containing grassland, woodland, a dyke and a pond. Ridge and Furrow is also prominent. Adjacent to the River Soar. Owned by Sutton Bonington Parish Council.	rushcliffewildlife.co.uk/sites/ suttonbonington.html
27	The Hook / Trent Field Holme Road, West Bridgford Access from the junction of Holme Road and Mona Road	Meadow and recreational area alongside River Trent. Owned by Rushcliffe Borough Council.	friendsofthehook.org.uk See page 16 for Friends of the Hook
28	The Green Line Access from Boundary Road to Melton Road	An attractive stretch of urban disused railway, vegetated by scrub and grassland. Owned by Rushcliffe Borough Council.	greenlineconservation.com
29	Upper Saxondale Community Nature Reserve	An area of woodland and wildflower meadow. Owned by Upper Saxondale Resident Association.	woodlandtrust.org.uk/visitin g-woods/woods/upper- saxondale-community- woodland/
30	Wilford Claypits, Wilford, NG2 7NZ	Disused clay-pit which has developed into important base-rich grassland, scrub and marsh communities. Managed by Notts Wildlife Trust.	nottinghamshirewildlife.org /nature-reserves/wilford- claypit
31	Willoughby Wood, Willoughby on the Wolds	6 acres of young woodland near Willoughby on the Wolds, part of the Woodland Trust's 'Woods on your Doorstep' scheme. Owned by the Woodland Trust.	woodlandtrust.org.uk/visitin g- woods/woods/willoughby- wood/
32	Wilwell Farm Cutting Access from entrance track on the B680 between Ruddington and Wilford just before the ring road bridge.	A site between Ruddington and Wilford incorporating woodland, scrub and some of the best neutral grasslands and marshes. Managed by Notts Wildlife Trust.	nottinghamshirewildlife.org /nature-reserves/wilwell- farm-cutting-nature- reserve See page 20 for Friends of Wilwell Farm Cutting Nature Reserve

For more information on Green Spaces, please see the Nature in Rushcliffe booklet: rushcliffe.gov.uk/media/c12kcxss/natureinrushcliffe.pdf





Parks and Pitches

Мар	Location	Facilities Available	Contact/Booking Information
32	Alford Road Sports Pitch, West Bridgford, NG12 4AU	Changing/toilet facilities. Children's play area, teen shelter and basketball court.	Book a pitch through pitchbooking.com communityfacilities@rushcliffe .gov.uk 0115 9148553
33	Boundary Road Play area, West Bridgford, NG2 7DB	Play park suitable for children 0-12. Small leave to ride and bike track.	Enquiries: communityfacilities@rushcliffe .gov.uk 0115 9148553
34	Bridgford Park, Central Avenue, NG2 6AT	Toilets and coffee available on site. Tennis courts (need to be booked in advance). Children's play facilities on site.	To book courts: admin@activeace.co.uk
4	Cotgrave Country Park, Hollygate Lane, NG12 3HE	. There are no toilet facilities however free car parking is available for motorists on Hollygate Lane (the car park has a height barrier).	cotgravecountrypark.co.uk See page 17 for Friends of Cotgrave Country Park
35	Gresham Sports Park, Wilford Lane, West Bridgford, NG2 7YF	Sports pavilion has a room available for hire – up to 50 people. Newly refurbished sports facilities, including football pitches. Extensive car parking available.	Book a pitch through pitchbooking.com Enquiries: communityfacilities@rushcliffe .gov.uk 0115 9148553
10	Holme Pierrepont Country Park, Adbolton Lane, NG12 2LU	A 270-acre country park, dominated by a watersports lake, but surrounded by areas of woodland, small pools and grassland. Paths for walking/cycling/running and lots of activities available on site. Meeting facilities available to hire.	nwscnotts.com Car park (charges apply)





Parks and Pitches

Мар	Location	Facilities Available	Contact/Booking Information
15	Manor Farm Park and Woodlands, Castle Hill, East Leake, LE12 6LU	Nearly 100 acres of farmland including wildflower meadow, lake, reed beds, woodland and willow coppice.	manorfarm.info 01509 852525
16	Meadow Park, Gotham Road, East Leake, LE12 6QL	Site around 45 acres big, with paths and informal 'play' area suitable for picnics and games.	Enquiries: communityfacilities@rushcliffe.go v.uk 0115 9148553 east-leake.co.uk/meadow-park
20	Rushcliffe Country Park, Ruddington, NG11 6JS	Contains areas of woodland, grassland, wildflowers, plus a small lake, visitor centre, toilets and children's play area and other activities. Refreshments available at peak times.	rushcliffe.gov.uk/leisure-and-culture/rushcliffe-country-park Car park open 8am - 6pm. The carpark is £1 for all day parking. See page 9 for Friends of Rushcliffe Country Park
36	West Park, Loughborough Rd, NG2 7JE	Sir Julien Cahn Pavilion available for hire – contact community facilities for more information. Tennis courts (need to be booked), cricket sports field.	communityfacilities@rushcliffe.go v.uk 0115 9148553 To book tennis courts: admin@activeace.co.uk







Walking Routes – Holme Pierrepont

Мар **Details** • Distance – 1.3km • Duration -Approximately 15m -20m Difficulty – Generally considered an easy route. Distance – 5.5km Duration – Approximately 1hr 10m -1rh 30m Difficulty – Generally considered an easy route. • Distance – 7.9km

- Colwick Woods Local Nature Reserve

 Country Park

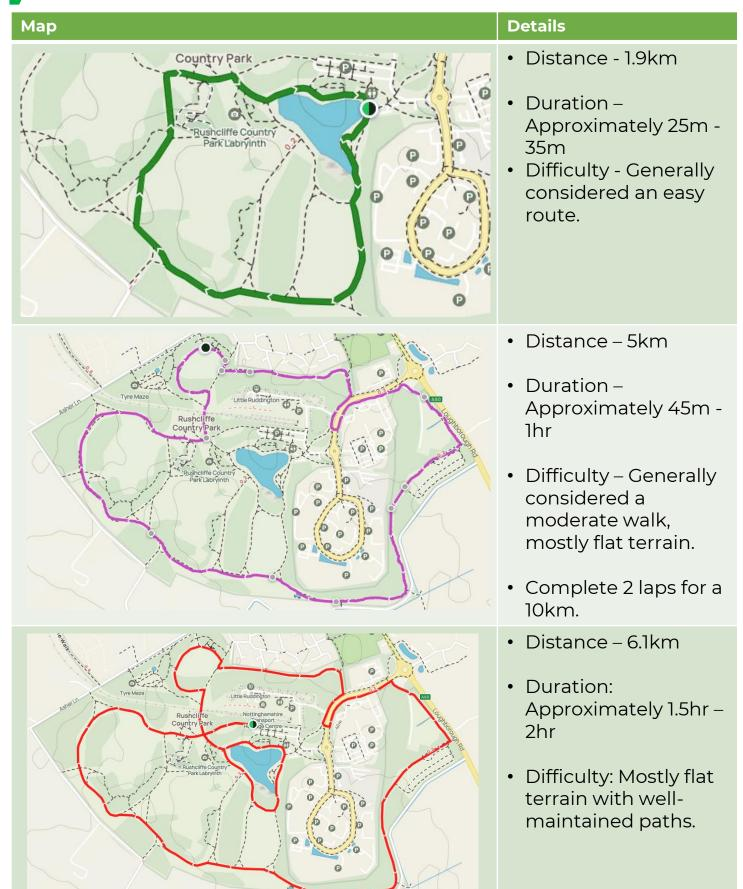
 A Footgoin

 Holme Plerrepont
- Duration –
 Approximately 1hr 50m –
 2hr 15m
- Difficulty Generally considered a moderately challenging route.





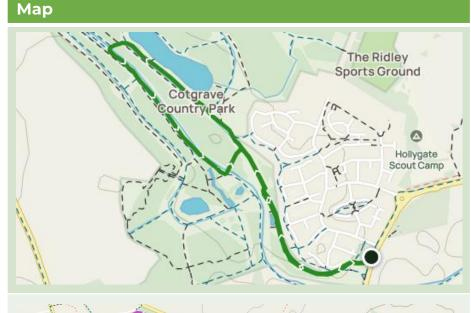
Walking Routes - Rushcliffe Country Park







Walking Routes - Cotgrave Country Park



Details

- Distance 3km
- Duration Approximately 30m -45m
- Difficulty Generally considered an easy route.



- Distance 4.75km
- Duration Approximately 45m -1hr
- Difficulty Considered a moderate walk. Includes a short but steep hill.



- Distance 5.8 km
- Duration Approximately 1.5hr -2hr
- Difficulty Considered a moderate walk. Includes two small hills and a moderate flight of steps.





Aim: The Rushcliffe 100 is a circular walk, 100km long around the Borough of Rushcliffe.

This walk explores the Wolds, following the Rivers Soar and Trent, and crossing the Vale of Belvoir. It passes through farmland, woodlands, and villages, including some high points. The route mainly uses public paths and bridleways, with minimal road sections.

Challenge: The Rushcliffe 100 can be a great challenge and opportunity to explore beautiful scenery of Rushcliffe.

While it's a circular walk with no fixed start or finish, it's divided into six sections. These routes are given as a guide only. To walk any part of the 100km will require the use of your own map, and a degree of planning and map reading skill.

More: To find the six sections, guides and tips on completing the challenge, and more information click here or scan the QR code.







The Countryside Code

Aim: The Countryside Code is a set of guidelines for responsible behaviour in rural areas. It promotes respect for others, protection of the environment, and the enjoyment of outdoor spaces. By following the code, we preserve nature, show consideration, and create memorable experiences.

Respect everyone

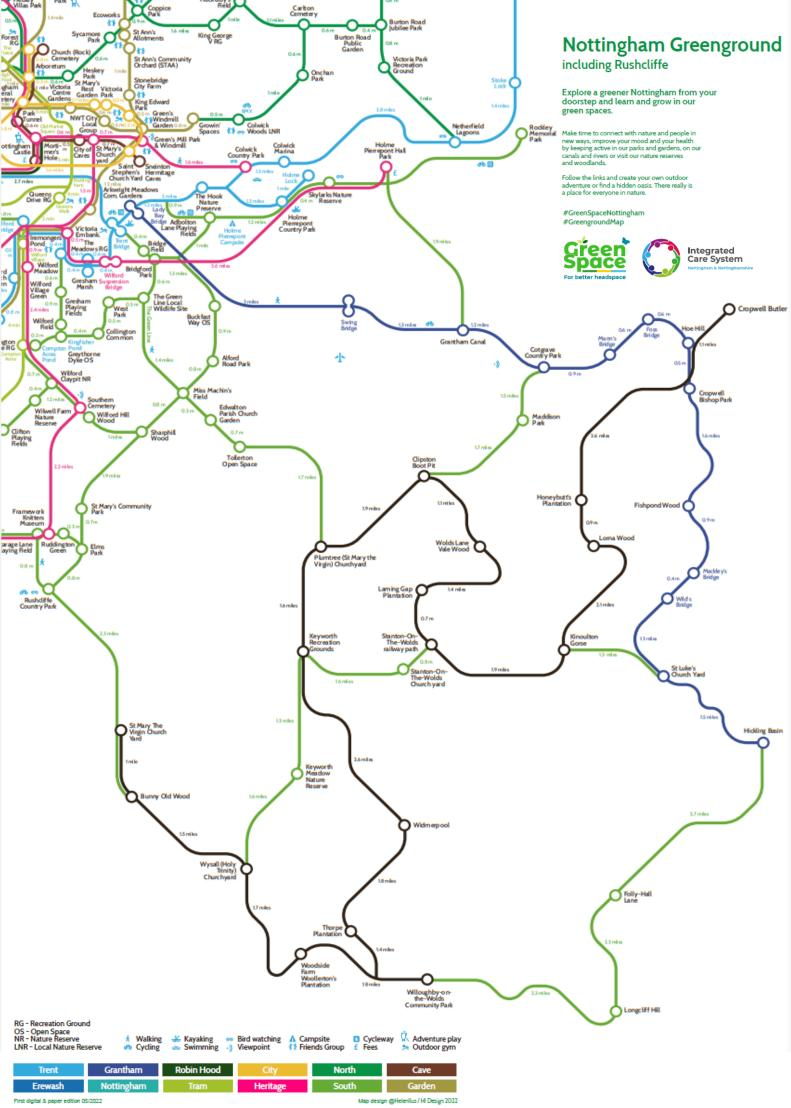
- Be considerate to those living in, working in and enjoying the countryside
- Leave gates and property as you find them
- Do not block access to gateways or driveways when parking
- Be nice, say hello, share the space
- Follow local signs and keep to marked paths unless wider access is available

Protect the environment

- Take your litter home leave no trace of your visit
- Take care with BBQs and do not light fires
- Always keep dogs under control and in sight
- Dog poo bag it and bin it any public waste bin will do
- Care for nature do not cause damage or disturbance

Enjoy the outdoors

- Check your route and local conditions
- Plan your adventure know what to expect and what you can do
- Enjoy your visit, have fun, make a memory





LIFE IS FOR LIVING

Outstanding care at home

Carefound Home Care offers families highly personalised hourly home care and live-in care enabling you to live comfortably at home, whatever your needs.



- Basic help in the home
- Companionship
- Medication help
- Personal care
- Mobility care
- Hospital to home
- Dementia care
- Specialist conditions care

Contact our local expert team in West Bridgford today!



0115 7270941



www.carefound.co.uk





